

Meeting Chew Valley Area Forum

Date Thursday, 12th February, 2015

Time 6.30 - 9.00 pm

Venue The Wellsway - Harptree Hill, West Harptree, BS40 6EJ

ASK THE FORUM (6.30PM)

Open public session

TEA BREAK

1.	WELCOME AND INTRODUCTION	7.30pm
2.	Note apologies from Forum members	
3.	Notes of the last meeting	
4.	Matters arising	
5.	YOUR CARE, YOUR WAY: LET'S PLAN COMMUNITY SERVICES TOGETHER	
	NHS BaNES Clinical Commissioning Group and the Council are working together to review community health and social care services and identify what's needed in the future.	
	Presentation, Q&A session and round table discussions	
6.	FUTURE AGENDA ITEMS	
7.	DATES OF FUTURE MEETINGS	9.00pm

CLOSE



Ask The Forum - Chew Valley

Date question submitted	How submitted (email, phone, etc)	Question	Action Y/N	Officer	Organisation	Response	Open/ Closed
20/11/14	CA Forum	Is the community speed watch scheme back in operation? –	N	Sgt Will Stephens	Avon and Somerset	Yes this is in operation in Temple Cloud; the Officer is now in place and is able to administer the paperwork. Any feedback on this scheme can be fed into the Chair of this meeting.	Closed
Pagg 26711/14 3	CA Forum	There is a growing level of concern about the number of organised cycling events and groups of cyclists particularly during the weekend using in the Chew Valley area. The concern raised was that where bikes riding two or three abreast has caused bad or impatient driving from motorists. How can these events be better managed and improve the education for both cyclist and motorists.	Y	Sgt Will Stephens	Avon and Somerset Police	The police agreed that more could be done around an awareness campaign. Sgt Will Stephens agreed to follow up with colleagues including the Council and report back at a future meeting.	Open

This page is intentionally left blank

Crime figures for Chew Valley since last Forum Meeting

Offence	21 st November 2013 – 26 th January 2014	21 st November 2014 – 26 th January 2015	
Theft	13	20	
Criminal Damage	4	4	
Burglary Dwelling	0	2	
Burglary Non-Dwelling	5	14	
Page Assault	5	5	
ਾ Public Order	1	3	
Drugs	1	4	

From these figures, it can be seen that crime has increased slightly since this time last year.

We have recently had a spate of non-dwelling burglaries. We have had approximately 8 since the beginning of January 2015. This is unusual for this area but several of these were on the same night and are likely to have been the same offenders. The Winford area have also been hit badly recently and there is extra work being conducted around this, to ensure that the suspects are identified quickly and brought to justice. It is likely that the same people are responsible for this rise in non-dwelling burglaries. They appear to be targeting tools and garden equipment. The message we are sending is to ensure your security is as good as it can be. Crime prevention advice is available should you require this.

The rural crime team are also planning some extra patrols in the area to target this issue.

There has also been a slight increase in the number of thefts. The Co-Operative in Chew Magna was hit hard in the lead up to Christmas. As a result, staff have become very vigilant and good at noticing suspicious behaviour. Reports of thefts at the location have decreased considerably since Christmas.

This page is intentionally left blank



Connecting Communities Note of the meeting of the Chew Valley Area Forum held on Thursday, 20th November, 2014, 6.30pm in The Wellsway - Harptree Hill, West Harptree, BS40 6EJ

Meeting Attendance				
Rodney Douglas Andrews	Chew Magna Parish Council			
Kate Atkinson	Temple Cloud & Cameley Parish Council			
Mike Bolwell	Avon and Somerset Police			
Judith Chubb-Whittle	Stanton Drew Parish Council			
Tony Crouch	Chair, Keynsham Connecting Communities Forum			
Richard Curry	Chair, Chew Valley Area Forum			
Richard Daone	Bath & North East Somerset Council – Planning Policy Officer			
Sara Dixon	Bath & North East Somerset Council – Stronger Communities Officer			
David Dixon	Bath & North East Somerset Council - Stronger Communities Officer			
Peter Duppa-Miller OBE	Local Councils Association			
John A Harvey	Stanton Drew Parish Council			
Mark Hayward	Bath & North East Somerset Council - Strategy & Performance Officer			
Chris Head	West of England Rural Network			
Wera Hobhouse	Paulton Resident			
Richard Ireland	West Harptree Parish Council			
Rosemary Naish	Clutton Parish Council			
Councillor Vic Pritchard	Bath & North East Somerset - Ward Councillor			
Glyn Samways Avon and Somerset Police				
Inspector Will Stephens Avon and Somerset Police				
Jill Tovey	Chew Valley Resident			
Councillor Tim Warren	Bath & North East Somerset – Ward Councillor			
John Weiss	Ubley Parish Council			

1. Welcome and Introductions

1.1 Richard Curry Chair of the Forum welcomed everyone to the meeting. The aim of the Forum is to improve collaboration and engagement between the public sector, voluntary sector and the local community. As a way of encouraging members of the public to attend our meetings, at our last meeting we agreed to split the meeting into two parts.



- 1.2 The first part of the meeting, 'Ask the Forum', will be an informal open session where members of the public and forum members are invited to ask questions. This will last no longer than 1 hour. The second part of the meeting is more formal and will include presentations and invited speakers on topical issues.
- 1.3 'Ask the Forum' session will finish at 7.20pm, there will be a short tea break before commencing the second part of the meeting. Members of the public are invited to stay if they wish.

2. Ask the Forum

- 2.1 The Chair invited questions. There were no questions submitted in advance of the meeting.
- 2.2 Will Stevens from Avon and Somerset Police provided the meeting with an update covering the Chew Valley.
- 2.2.1 The levels of crime that has been report in the area is low.
- 2.2.2 An aim of the Police in the area is to remain highly visible.
- 2.2.3 In the lead up to Christmas there will be a visible level of patrols.
- 2.2.4 The PACT meeting for the Chew Valley area will no longer be meeting. Reports will now be presented at the Chew Valley Area Forum. The intention will be to have a representative present at Forum.
- 2.2.5 There has been a level of anti-social behaviour investigated in Bishop Sutton, Gemma is monitoring this and is engaging with the young people in the area. An honest reflection of the issues is required and any additional reporting will help with this.
- 2.2.6 There are visible patrols on Norton Lane to keep check on vehicles speeding when using as a cut through.
- 2.2.7 A pedal store in Chew Valley has been requested and ideas are being looked at.
- 2.2.8 Speeding issues on the A37 are logged; the statistics report will be looked at and reported back to the next meeting.
- 2.3 Mike Boswell from Avon and Somerset Police provided the meeting with an update covering Paulton.
- 2.3.1 There has been widespread concern raised by farmers due to the level thefts from barns and stables. Farmwatch is operational and the intention is that messages will be got out through this group.



- 2.3.2 Criminals appear to be watching properties and planning before carrying out the thefts.
- 2.3.3 Operation shogun has been operational. Farmers and the police are buddying up in Land Rovers and are using radio communications to report any strange activities.
- 2.3.4 There have been a number of barn fires across the area, information was requested using the media and a person has been arrested and bailed for the offences. There fires have stopped since the arrest was made.
- 2.3.5 A tractor that was stolen in Stanton Drew, enquiries are ongoing.
- 2.3.6 A problem was investigated in West Harptree regarding issues with a dog, no criminal offences were committed but the owner has been made aware of their responsibilities to the animal.
- 2.3.7 A report was made of two men in a van trying to sell a generator. Descriptions and registration number should be fed into the Police where incidents like this occur.
- 2.4 Questions and comments
- 2.4.1 Was the tractor that was stolen stripped down for parts? It is unknown if the tractor was stripped down but it was it would have been easier to move and ship out of the UK.
- 2.4.2 There was a report of two men in East Harptree being apprehended, what happened? The Police attended a call but the vehicle was gone, we remain on the lookout for this.
- 2.4.3 Is the community speed watch scheme back in operation? Yes this is in operation in Temple Cloud; the Officer is now in place and is able to administer the paperwork. Any feedback on this scheme can be fed into the Chair of this meeting.
- 2.4.4 There is a growing level of concern about the number of cycling events that are taking place in the Chew Valley area, a number of the events have official permission but there are others that do not. The issue is that where bikes are riding two or three abreast is causing bad or impatient driving from motorists. The police agreed that this is an item that they will report back on at the next meeting; the initial thoughts are that there needs to be a better level of education between cyclists and other road users to ensure everybody's road safety.
- 2.4.5 A suggestion was raised around the cycling issue. In the longer term thought is needed for finding ways to keep motorists and cyclists separated when possible as they do not mix well.
- 2.5 Ed Brammal, Neighbourhoods Manager for Curo, has agreed to answer any Curo related questions. Ed was unable to be present at this meeting but is happy to have questions passed on to him.



(15 MIN BREAK)

3. Apologies and notes of the previous meeting

- 3.1 Apologies were received from Councillor Paul Crossley (B&NES) and Ed Bramall (Curo).
- 3.2 The notes were agreed as an accurate record.

4. Matters arising

4.1 Highways Issues

- 4.1.1 The closure of Chew Stoke High Street has resulted in a diversion being put into place that signposts people on a fifteen mile diversion for a five hundred yard stretch of road. Environmental Services Director, Matthew Smith was invited to attend this meeting but declined. The solution that was put in place was not sufficient and appears to have been an urban solution in a rural area. The road that passes the Pony and Trap pub was brought into a state of gridlock.
- 4.1.2 In one month's time another situation will be created when Chew Valley High Street is closed due to Hibernia roadworks.
- 4.1.3 The closures are having a negative impact on businesses with very little understanding to this matter being given. It takes a long time for businesses to recover from such a loss in trade.
- 4.1.4 School coaches that use the routes are impacted and late attendance has been a result of the delays.
- 4.1.5 There needs to be a better level of communication about planned highways works with businesses and the communities being better informed.
- 4.1.6 It was commented that the closure of Dundry Hill was miss-managed.
- 4.1.7 There was a suggestion made that more consideration should be given the contractors to carry out works overnight.

5. Placemaking

5.1 The Chair welcomed Richard Daone to the meeting. Richard gave a presentation on the Placemaking Plan consultation.



- 5.2 The consultations documents are available online at: http://www.bathnes.gov.uk/services/planning-and-building-control/planning-policy/placemaking-plan
- 5.3 The attached presentation that accompanies these minutes covers the full presentation that was provided at the meeting.
- 5.4 Question and answers raised during this item are as follows:-
- Q Has there been any definition set out about local green spaces?
- A Yes, this is included in options document in the planning framework.
- Q Is there communication about the plan being placed in the Chew Valley Gazette?
- A Local media is being co-ordinated and it we will check that the publication is included.
- Q Has the extension to the boundaries for affordable housing been agreed?
- A Yes a parish is able to extend.

(*It was commented that other than Bishop Sutton no other parishes are keen to extend)

6. Area profile, forum priorities and action plan

- 6.1 Sara Dixon referred to the amended profile previously circulated to group. This is a working draft and aims to provide an overview of the population and its characteristics and gain a better understanding of the issues and opportunities affecting the local community. More work is required on developing the profile further, particularly around the areas where the priorities have been identified.
- 6.2 The forum was asked to think about any gaps that may exist and what else could be included. We need to decide how we will move the profile forward.
- 6.2.1 It was suggested that data around first and second car ownership would be useful to have included, this would show how high the level are in some parishes.
- 6.2.2 Data on GP Surgeries would be seen as a useful addition.
- 6.3 The point was raised that there are four existing Neighbourhood Plans within the Chew Valley area, we need to be careful that there is not duplication occurring.
- 6.3.1 The Forum profile is a broader document than the Neighbourhood plans. An effort to avoid confusion with overlaps needs to be considered.
- 6.3.2 There needs to be coverage that takes in the whole area which includes parishes without neighbourhood plans and cross reference to the parishes that do have them.
- 6.3.3 Volunteers are required to take the area profile onto the next stage.



7. Rural Broadband

7.1 The broadband discussion was differed to the next meeting. A new officer has been appointed and will be able to provide a clearer explanation of what is being done and take on actions from the forum.

8. 10 in 100 Project

- 8.1 For information. The Council's internal 10 in 100 project, which aims to bring forward the ideas of staff through a supported programme, is exploring the idea of offering this to the community. Any ideas for this programme to be sent to Sara Dixon.
- 8.2 Previous projects included; Parish Rangers, incentives for volunteers, Book Bugs, Reading between the lines, shopping plus, Wheels for All and Warpit.

9. Any other business

9.1 None

10. Future agenda items

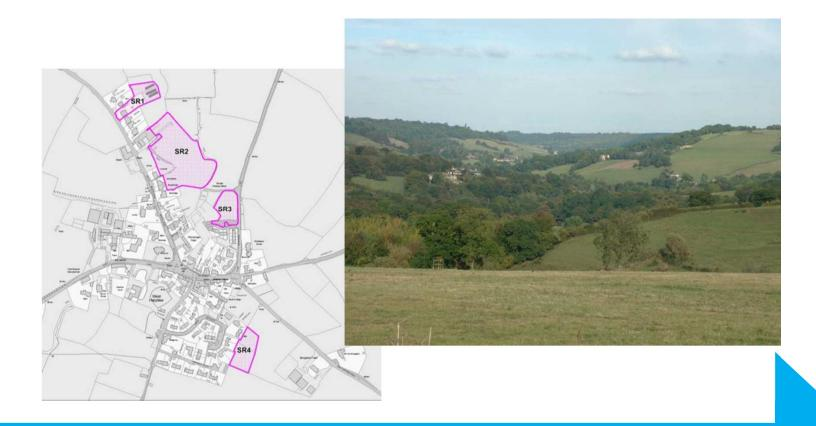
- 10.1 Scheduling Highway works.
- 10.2 High Speed Broadband
- 10.3 Cycling Issues Police Update

11. Dates of future meetings

11.1 Wednesday 12th February 2015, 6.30pm, The Wellsway - Harptree Hill, West Harptree, BS40 6EJ



PLACEMAKING PLAN



Bath and North East Somerset – *The* place to live, work and visit



Placemaking Plan

Presentation to cover:

- » Overview of scope/programme
- » Options document content
- » Public consultation
- » Next steps working towards Draft Plan

Placemaking Plan: Scope & Purpose

- » Complement Core Strategy Part 2 of Local Plan
- » Allocating sites for development land use mix/development & design principles
- » Designating Local Green Spaces
- » Update infrastructure requirements align provision
- » Detailed Development Management policies (review remaining B&NES LP Policies)



Key Issues: Scope

- » Site Allocations:
- Bath Enterprise Area
- Bath other
- Keynsham
- Somer Valley
- Rural

- » DM Policy Areas e.g.
- Housing
- Retail
- Employment
- Transport
- Green Infrastructure
- Lighting
- Energy Minerals
- SUDS
- Local Food
- Renewable Energy

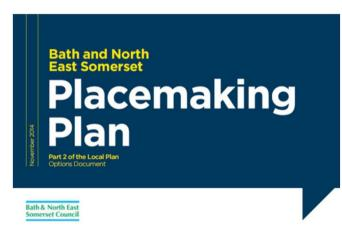
Programme

- » Options document/consultation Nov 2014
- » Draft Plan September 2015
- » Submitted for Examination January 2016
- » Examination March 2016
- » Inspector's Report July 2016
- » Adopted September 2016



Options Document

- » Main site allocation options test reasonable alternatives
- » Local Green Space options suggested spaces for comment
- » Development Management policies proposed approach/options
- » Feedback/consult on results of work with town & parish councils
- » Stakeholder involvement in preparing Draft Plan



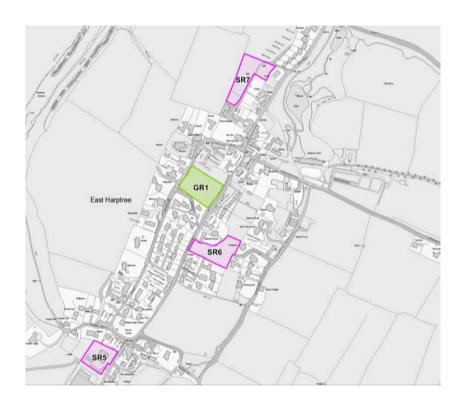


Options Document: Sites/Local Green Spaces

- » Successful working with town & parish councils options document reflects input
- » Site allocation and local green space designation options included for RA1 and RA2 villages
- » Site allocation options context, vision and emerging development & design principles

Bath & North East Somerset Council

Options Document: Sites/Local Green Spaces



SR6: Context

- The site is within the HDB and is surrounded by housing.
- The site is an undeveloped area left over from a planning permission for residential development granted in 1969.

 The site is an undeveloped area left over from a planning permission for residential development.
- The site is covered by improved grassland and has a number of trees on the site which will need to be investigated.
- The site is close to the village amenities including the school and the shop.
- The site is enclosed by hedgerows and housing however some of the existing hedgerows will need restoring.

- There site is not in or adjacent to the East Harptree conservation area and it would not affect the setting of any historical assets.
- There are no landscape issues with potential development of this site.
- There is an existing access into the site from Water Street.
- East Harptree Primary School has a capacity issue and there is no scope to expand the school. There is a small area of land adjoining the primary school which is safeguarded by the Council's Local Plan for educational purposes. Any development will need to provide a solution to the educational issue.

Vision

- A development which complements the local materials and provide market and affordable housing could be suitable on this site.
- The East Harptree Primary school needs to expand, a development on this site could provide for expansion. The Local Education Authority has not programmed the school's expansion but any development proposal for the site should include land or funds to enable this to happen.

EMERGING POLICY APPROACH: SR6 DEVELOPMENT AND DESIGN PRINCIPLES

- 1. Up to 10 dwellings.
- Have particular regard to site layout, building height, and soft landscaping, to minimise the visual impact of the development
- Building materials should reflect the local materials which include clay-tiled roofs; a mixture of natural building materials including Carboniferous Limestone and red sandstone.
- New development should not intrude upon the skyline.
- Ensure that development would not be harmful to the hedgerows on the boundaries of the site and where possible reinstate the hedgerows.
- Provide a pedestrian link with Middle Road.
- Where illumination is proposed, it should be designed to avoid intruding into areas where darkness is valued as a characteristic feature of the village.



Options Document: HDB Review

- » Town & Parish Councils given opportunity to inform exercise of reviewing HDBs
- » Two elements to review reflect new development/commitments & review against principles
- » Options document outlines principles
- » Reviewed HDBs to be set out in Draft Plan (see next steps)

Options Consultation

- Consultation period: 27.11.14 30.01.15(9 weeks)
- » Mail outs/publicity
- » Exhibitions/drop-in events
- » On-line consultation system
- » Comments submit by 30.01.15
- » Longer period of stakeholder engagement on Draft Plan

Placemaking Plan options consultation

What type of development?

Ensuring excellence in new development proposals?

Safeguarding our natural and historic assets?

An opportunity to influence the emerging vision and design principles for development sites in Bath, Keynsham, the Somer Valley and the Rural Areas and to help shape new planning policies.

Consultation ends on 30th January 2015

Find out more about the consultation and to respond online at www.bathnes.gov.uk/placemakingplan

Bath & North East Somerset Council



Options Consultation

Town & Parish Council role:

- » Helping to publicise consultation/drop in events
- » Opportunity to hold your own events linked to neighbourhood planning (B&NES support available)
- » Commenting directly on the document



Placemaking Plan: Next Steps

- » Continue collaborative working in preparing Draft Plan
- » Close relationship with neighbourhood planning work
- » 3 main areas of work:
 - » Progressing site allocations
 - » Local Green Space
 - » HDB review



Placemaking Plan: Next Steps

- » Site allocations:
 - » Parishes at various stages further work ranges from refinement through to site suggestions (e.g. for limited affordable housing in Green Belt villages)
- » HDB review:
 - » Opportunity to input into review revised boundary to be set out in Draft Plan
 - » Need to undertake in context of national policy e.g. Green Belt
- » Local Green Space:
 - » Must come from local community
 - » Consider in context of other designations e.g. Green Belt, AONB, SSSI etc



Placemaking Plan: Next Steps

- » Council will be in touch later this year to:
 - » Outline opportunities to continue to be involved
 - » Circulate guidance/resources to support work
 - » Set out programme for work

Draft Agenda Planning – Connecting Communities Forum

Date	Bathavon Forum	Chew Valley Forum	Keynsham Area Forum	Somer Valley Forum
July 14	Not established	Disband CVAPAgree Terms of Reference	Disband CVAPAgree Terms of Reference	SVF disbanded in May 14Appointment of Chair and
		and Membership	and Membership	Vice Chair
		Appointment of Chair and Vice Chair	 Appointment of Chair and Vice Chair 	Workshop on priorities
Oct 14	Not established	Working arrangement and membership	 Working arrangement and membership 	Agree Terms of Reference (Carried forward from July)
		Core Strategy Update	Core Strategy Update	Meeting)
		Reviewing priorities/issues	Draft Keynsham Transport	Core Strategy Update
		Update from Police	Strategy	Update from Police
			Reviewing priorities/issuesUpdate from Police	
Nov 14	Not established	Ask the Forum	Ask the Forum	Ask the Forum
1407 14	140t Catabilatica	Placemaking Plan	Placemaking Plan	Placemaking Plan
		Area profile	Area profile	CCG Presentation
		Rural Broadband Briefing	Rural Broadband Briefing	
		note	note	
		10 in 100 Briefing note	10 in 100 Briefing note	
Feb 15	Not established	Ask the Forum	Ask the Forum	Ask the Forum
		CCG Community Services	CCG Community Services	CCG Community Services
Otr 1 Apr	Anna Duatilaa and Asticu	Review	Review	Review
Qtr 1 Apr – June 15	 Area Profiles and Action plans 	Area Profiles and Action plans	 Area Profiles and Action plans 	 Area Profiles and Action plans
duric 10	Green Spaces Strategy	AGM	• AGM	AGM
	(Parks and Open Spaces)	Green Spaces Strategy	Green Spaces Strategy	Green Spaces Strategy
	CCG Community Services	(Parks and Open Spaces)	(Parks and Open Spaces)	(Parks and Open Spaces)
	Review – Options paper	CCG Community Services	CCG Community Services	CCG Community Services
		Review – Options paper	Review – Options paper	Review – Options paper
			 Keynsham and Saltford Air Quality Management Plan 	

U
а
Q
Φ
N
α

Qtr 2 July – Sept 15	 Scheduled Capital Highways schemes Rural Broadband Healthwatch – focussing on key themes and CCG priorities (every 6 months) Placemaking update Multi Agency Community Safety Plan 	 Scheduled Capital Highways Rural Broadband Healthwatch – focussing on key themes and CCG priorities (every 6 months) Placemaking update Multi Agency Community Safety Plan 	 Scheduled Capital Highways schemes Keynsham Transport Strategy Healthwatch – focussing on key themes and CCG priorities (every 6 months) Keynsham Fire Station redevelopment Placemaking update Multi Agency Community Safety Plan 	Scheduled Capital Highways schemes Healthwatch – focussing on key themes and CCG priorities (every 6 months) Placemaking update Multi Agency Community Safety Plan
Qtr 3 Oct – Dec 15	Budget Fair Consultation	Budget Fair Consultation	Budget Fair Consultation	Budget Fair Consultation
Qtr 4 Jan – Mar 16	Healthwatch – focussing on key themes and CCG priorities (every 6 months)	Healthwatch – focussing on key themes and CCG priorities (every 6 months)	Healthwatch – focussing on key themes and CCG priorities (every 6 months)	Healthwatch – focussing on key themes and CCG priorities (every 6 months)